HAMILTONCOUNTYOHIO2020ANNUAL REPORT

THEODORE B. HUBBARD, P.E.- P.S. HAMILTON COUNTY ENGINEER





ERIC J. BECK, P.E.-P.S. Chief Deputy Engineer



TEATHER

February 27, 2020



THEODORE B. HUBBARD, P.E.-P.S. HAMILTON COUNTY ENGINEER

To the County and Township Officials:

It is a very special honor and privilege to welcome you to the 2020 Annual Meeting of County and Township Officials. This will be my last meeting to address you as the Hamilton County Engineer. I am officially retiring effective at midnight on February 29, 2020. Eric Beck will be the next County Engineer. It has been a remarkable honor and privilege to work for the citizens of Hamilton County as well as our Township and County Partners. I have enjoyed beyond measure working with you as a team to solve the many corridor challenges faced over the years for the benefit of the travelling public.

The winter season so far has been extremely mild, and salt inventories are plentiful. Even though the salt supply has been abundant, we did see the unit prices increase to almost \$90 per ton. Hopefully a decrease in the unit price of salt will be realized if the weather remains mild.

Local government cooperation continued to make great strides in 2019. Many of the larger long term projects such as Winton Road, Sycamore Road and Cheviot Road were advanced to construction or completed last year. This was made possible by leveraging and pooling our local resources to secure needed grant funding. The Hamilton County Engineer's Office (HCEO) 2019 Construction Program, with inclusion of the 20% Fund Program and the Municipal Road Program was once again 3 times greater in value than the local funding provided from resources administered by the HCEO.

A very large effort was made this year to address major land slide problems that threaten the Hamilton County Roadway System. The major slides along Cliff Road and Summit Road were addressed as well as one of the slides along Hillside Road. Additional slide correction projects are targeted for the months to come along Asbury Road, Markley Road, Wesselman Road, Witt Road and Zion Hill Road.

The most recent \$5 Motor Vehicle Permissive License Fee increase brought in additional revenue in Calendar Year 2019, which made it possible to replace bridges on Ragland / Turpin Road and Keller Road as well as rehabilitate the Hillside Road Bridge. A portion of this funding was targeted and set aside to help grow the local match pool to strengthen our collective ability, along with funding commitments put in place by Cincinnati, to compete for other state and federal grants needed to complete the \$335 million Western Hills Viaduct Replacement Project.

A special thank you needs to be extended to Governor Mike DeWine and the Ohio State Legislature for listening to the coalition of chamber of commerce, contractors, truck industry and local government representatives including the Ohio County Commissioners Association, the Ohio Township Association and the Ohio County Engineers Association regarding the need to adjust the Ohio gas tax. Governor DeWine signed legislation this past spring that increased the Ohio gas tax by 10.5 cents. Many townships will see their gas tax revenues double thanks to State Representative Bill Seitz who fiercely fought back efforts by some to erode the gas tax revenue formula for urban townships. The HCEO will also benefit from this gas tax increase by generating additional new revenue to address future infrastructure operational needs.

The following report provides an overview of our past year activities as well as our goals and projects for the future. Please review the enclosed material as well as the exhibits on display. Your input is most deeply appreciated.

Your questions, comments and suggestions, as always, are welcome, helpful and deeply valued.

Very truly yours,

BHubbarel

Theodore B. Hubbard, P.E.-P.S. Hamilton County Engineer



Table of Contents

Ted Hubbard Welcome Letter	2
Table of Contents	3
Contact Information	4
Hamilton County Facts & Data	5
Engineer's Office Functions	6-9
License Revenue Program	10
Motor Vehicle Registration	11
License Revenue - 2019 Township Distribution	
License Revenue - Annual Township Distribution	14-17
County & Township Funded Projects for 2019 & 2020	
Projected 2020 and 2021 Roadway Projects	22
Projected 2020 and 2021 Bridge/Slide Projects	23
2019 Construction Projects	
2019 Paving Information	
2019 Stormwater Information	27
Financial Report	
Traffic Department Information	
County Snow & Ice	
2019 Snow Roadeo Winners	

Contact Us

We strongly recommend our web site at www.hamilton-co.org/engineer for the latest, and pertinent information. At the web site you can view project and construction news, Hamilton County Storm Water District information, order maps and much more. Departmental information is available on our web site.

Address:	Todd Portune Center for County Government 138 East Court Street, Room 700
	Cincinnati, Ohio 45202
Voice:	513.946.4250
Fax:	513.946.4288
Internet:	www.hamilton-co.org/engineer
Email:	hce.webmaster@hamilton-co.org

CONTACT INFORMATION

HAMILTON COUNTY, STATE OF OHIO

Formed in 1790, Population 2018 Census 816,684 with 414 Square Miles, 12 Townships, 36 other Municipalities, and City of Cincinnati, and over 360,000 parcels of land.



General Information General Information Eric Beck, P.E - P.S. Todd Gadbury, P.E., S.I. Robert Heidkamp, P.S. Todd Long, P.E.-P.S. Lisa Doerger Mark McGownd Charlene Vollhardt Tom Brayshaw, P.E. Mike Pittinger, P.E. Jodi Couch Rob Duncan Rick Feller Jim Hetzel, P.S. Jay Jones

Michelle McMullen Kirk Music

Jeff Newby, P.E., S.I. Mike Rodziewicz, P.S.

Kris Farmer Fred Schlimm Tom Spille Dennis Vitolo Caroline Waddle

THEODORE B. HUBBARD, P.E-P.S. HAMILTON COUNTY ENGINEER

Phone: 513-946-8902 Fax: 513-946-4288

Todd Portune Center for County Government 138 East Court Street, Room 700 Cincinnati, OH 45202-1258 www.hamilton-co.org/engineer Email: Eric.Beck@hamilton-co.org

Office Hours Monday - Friday: 7:30-4:00

Todd Portune Center for County Government	946-4250
Burlington Facility	946-8900
Chief Deputy Engineer	946-8432
Planning and Design Engineer	946-8445
Deputy Surveyor, GIS, Computer	946-4265
Deputy Engineer / Records/ Storm Water	946-4254
Budget and Finance Director	946-4278
Fleet Superintendent	946-8409
Administrative Assistant/Compliance Officer	946-8902
Professional Engineer Bridge Department	946-8419
Professional Engineer 2	946-8431
Purchasing Agent I	946-4272
Western Maintenance Supervisor	946-4968
Sign Shop Foreman	946-8415
Professional Surveyor	946-4263
Information System Manager	946-4270
Road Records Supervisor	946-4299
Eastern Maintenance Supervisor	946-4978
Professional Engineer Traffic Department	946-8421
Tax Map, GIS	946-4284
Central Maintenance Supervisor	946-8922
Project Funding Coordinator	946-8912
Traffic Signals Foreman	946-8412
Tax Map Supervisor	946-4259
Human Resources Supervisor	946-4271
-	

946-4400	Animal Shelter (SPCA)	541-6100
946-4420	Hamilton County Public Health	946-7800
721-4580	Job & Family Services	946-1000
946-8230	Mental Health & Recovery Board	946-8600
946-4000	Developmental & Disabilities Services	794-3300
946-4550	Metropolitan Sewer District	244-5500
946-4646	Ohio Kentucky Indiana (OKI)	621-6300
825-2170	Hamilton County Park Board	521-7275
946-3000	Planning & Development	946-4550
946-8700	Hamilton County Recorder	946-4600
946-5000	Regional Computer Center	352-6400
946-4700	Hamilton County Sheriff	946-6400
674-4200	Soil & Water Conservation	772-7645
632-7000	Hamilton County Treasurer	946-4800
263-8200	Veterans Service Commission	946-3300
946-7777	Zoning	946-4502
	946-4420 721-4580 946-8230 946-4000 946-4550 946-4550 946-4646 825-2170 946-3000 946-8700 946-5000 946-4700 674-4200 632-7000 263-8200	946-4420Hamilton County Public Health721-4580Job & Family Services946-8230Mental Health & Recovery Board946-4000Developmental & Disabilities Services946-4550Metropolitan Sewer District946-4646Ohio Kentucky Indiana (OKI)825-2170Hamilton County Park Board946-3000Planning & Development946-8700Hamilton County Recorder946-5000Regional Computer Center946-4700Soil & Water Conservation632-7000Hamilton County Treasurer263-8200Veterans Service Commission

Hamilton County Facts and Data

GENERAL DATA

Population (2018)	816,684 (Including Municipaliti	ies)	
Area	414 square miles	Luce to the H	
Source: https://factfinder.census.gov			
High Lowe	thouse Elevation549 Feeest Elevation1,081 Feeest Elevation450 Feeest Natural Elevation963 Fee	et (Rumpke Landfill)	ain

2018 POPULATION

Anderson Twp.	<u>44,081</u>	Harrison Twp.	15,863
Colerain Twp.	59,376	Miami Twp.	16,079
Columbia Twp.	4,507	Springfield Twp.	36,644
Crosby Twp.	2,822	Sycamore Twp.	19,471
Delhi Twp.	29,786	Symmes Twp.	14,913
Green Twp.	59,175	Whitewater Twp.	5,503

308,220

Source: .https://development.ohio.gov

Information available to the public includes:

- Surveys
- Field Notes
- Section Corners
- E-File
- 2019 Aerial Photos
- Benchmarks (survey monuments with state plane coordinates and elevation)

TOTAL

 Tax Maps (shows property lines, roads, subdivision names, Book-Page-Parcel)





HAMILTON COUNTY ENGINEER'S OFFICE

THEODORE B. HUBBARD, P.E. - P.S.

www.hamilton-co.org/Engineer



MAINTENANCE DEPT.

- Largest Department in Engineer's Office
- Maintains Roadways
 - Snow & Ice Removal in winter
 - Fix potholes
 - Cut brush/mow in Right of Way
 - Stabilize road & hill slips
 - Pipes/walls/piers & guardrails
 - Roadkill & foreign object removal
- 3 Divisions & 2 Substations
 - Divisions
 - Eastern located in Newtown
 - Central located in Burlington Area
 - Western located just outside Miamitown
 - Substation (locations)
 - Delhi Township
 - City of Harrison
 - Service Garage & Traffic Dept - Hartwell

For more information visit: www.hamilton-co.org/engineer/maintenance.htm or scan the QR Code to the right -->



BUDGET DEPT.

- Budget of \$20 mil + for roads & bridges
- Responsible for procurement of equipment & materials for projects
- Monitors payroll & Capital Improvement Projects

How the Engineer's Office is funded

- Fuel taxes
- Motor Vehicle Registration Fees
- Supplemental Funds (voted bond issues & levies, as well as fines)

For more information visit: www.hamilton-co.org/Engineer/budget.htm or scan the QR Code to the right -->











ONLINE INFORMATION

 Engineer's Office Manuals Benchmarks Subdivision Manual Section Corners Driveway Manual Transfer & Conveyance Standards For this information and more visit www.hamilton-co.org/engineer/tacmaps_new.htm or scan the QR Code to the right -->



PLANNING & DESIGN DEPT.

- Responsible for all improvement plans for county roads
- Includes
- Development of improvement concept
- Preparation and/or review of detailed plans
- Acquisition of easements and/or Right of Way
- Preparation of notes and quantities for bidding
- Selection of contractor for improvements

- Project types include

- Road/Lane widening
- Drainage/storm sewer improvements
- Installation/repair of guardrails
- Sidewalk replacement
- Resurfacing of pavement
- Capital Improvement Program

For more information visit: www.hamilton-co.org/engineer/planning_design.htm or scan the QR Code to the right -->



ONLINE INFORMATION

CAGIS Online - Tax Maps - Surveys For the CAGIS map visit: http://cagisonline.hamikonco.org/cagisonline/index.html or scan the OR Code to the right ->



HAMILTON COUNTY STORM WATER DISTRICT (HCSWD)

- Administered by The Hamilton County Engineer's Office
- In partnership with other offices
- Hamilton County Soil and Water Conservation District
- Hamilton County Department of Planning and Development
- Hamilton County Public Health
- City of Cincinnati Stormwater Management Utililty
- The Metropolitan Sewer District of Greater Cincinnati
- Goals
 - Protection of Watersheds
 - Compliance with federal storm water permit requirements
 - Minimize impact of local flooding
 - improvement of overall health of local rivers, streams, & creeks
- Membership of District
 - 38 of 49 jurisdiction in Hamilton County including all 12 townships

For more information visit: www.hamilton-co.org/stormwater/ or scan the QR Code to the right -->



For more information visit: www.savelocalwaters.org/ or scan the QR Code to the right -->







*	areas Billing and	RIGHT OF WAY LEGEND SHEET	1 Inf
	No. of Concession, No. of Conces	HARRISON AVENUE IMPROVEMENTS	
	10.570-s 10.574	OTT OF OROMAN LAND A LA	s.
-	8,730,	THE CANADA AND AND AND AND AND AND AND AND AN	
	Station and		
	Statute -		
	1.000.00	Marine The State	
1	Laren. E Mill Roman Anno	The set of	
3			

HAMILTON COUNTY ENGINEER'S OFFICE

THEODORE B. HUBBARD, P.E. - P.S.





SURVEY/GIS DEPT.

- Land Surveying

- Record	Keeping
----------	---------

- Tax Maps
- Benchmarks
- Surveys
- Section & Military Survey Corners
- Maintain Tax Maps
- Review of Deeds
- Editing of data for CAGIS



For more information visit: www.hamilton-co.org/Engineer/survey_GIS.htm or scan the QR Code to the left <--

For Recorders Plat Books Pre Apr 2003 visit: http://recordersoffice.hamilton-co.org /helpful_information/plats.html or scan the QR Code to the right -->



N

slo

N

M

N

RIU

EE

For the CAGIS map visit: http://cagisonline.hamilton-co.org/cagisonline/index.html or scan the QR Code to the left <--







CONSTRUCTION/PERMITS DEPT.

- Issues Permits for work done in Public Right of Way & Subdivisions

PERMITS

- Inspection of projects to ensure compliance with Permit Regulations
- Investigates complaints from public
 - Obstructions of Right of Way
 - Drainage problems
 - Illegally placed advertising in Right of Way
 - Problems due to new construction

CONSTRUCTION

- Inspection to validate fullfillment of contract

-Projects include:

- Intersection widening
- Sidewalk installation
- Storm sewer installation
- Road resurfacing

- Assist townships with road improvements

For more information visit:

www.hamilton-co.org/engineer/permits_const.htm or scan the QR Code to the right -->



ONLINE INFORMATION

- Engineer's Office Manuals - Subdivision Manual - Driveway Manual - Right of Way Manual - Transfer & Conveyance Standards For this information and more visit www.hamilton-co.org/engineer/iscemaps_new.htm or scan the QR Code to the right -->



TRAFFIC DEPT.

The traffic department is responsible for the operation of 165 traffic signals, the maintenance of the pavement markings and over 19,000 signs, and performs and reviews traffic studies.

The Signal Shop maintains the traffic signals and school flashers, performs quarterly inspections, adjust signal timings, upgrades equipment(i.e. pedestrian countdown signals, addition of uninterruptable power supplies, new controller units).

The Sign Shop performs the long line and intersection striping on the county roadways, plus the maufacturing and installation of roadway signs.

The Traffic Department performs a number of zone and traffic studies

- School Zones
- Speed Zones
- No Parking Zones
- Pedestrian Safety Zones
- Curve Advisory Speed Studies
- Sight Distance Studies
- Traffic Signal Warrant Studies
- All-Way Stop Warrant Studies
- Yearly traffic counts at intersections
- Yearly crash analysis of intersections
 Yearly sign inspection to retroreflectivity standards
- Review of Traffic Impact Studies for developments
- Review of traffic control plans

For more information visit: www.hamilton-co.org/Engineer/traffic.htm or scan the QR Code to the right -->







ONLINE INFORMATION

CAGIS Online - Tax Maps - Old Index Sheets - Surveys - Topographic Maps For the CAGIS map visit: http://cagisonline.hamitonco.org/cagisonline/index.html or scan the OR Code to the right ->



BRIDGE DEPT.

The Bridge Department is responsible for the inspection and maintenance of 421 bridges on the County roadway system. By state law, each structure must be inspected annually.

- Annual inspection of all county and township bridges
- Underwater inspections of below water features.
- Load Ratings performed for each structure per federal law.
 Submission of all inspection reports to the Ohio Department of Transportation.

Responsible for all plans for improvements or replacement of county bridges:

- Development of improvement concept.
- Preparation and/or review of detailed plans.
- Preparation of notes and quantities for bidding.
- Selection of contractor for improvements.
- Inspection and project management of bridge and retaining wall projects.

The Bridge Department also designs and constructs retaining structures to correct landslides, which affect the public right of way.

The Bridge Department oversees the daily work of the bridge maintenance crew. The "Bridge Crew" completes routine maintenance and minor repairs to keep the structures and retaining walls functioning as designed.

For more information visit: www.hamilton-co.org/Engineer/Bridges.htm or scan the QR Code to the right ->







LICENSE Revenue 20% License Revenue Program



ach year the County Engineer has distributed to the Townships a portion (20%) of the License Revenue added in 1989. Funding amounts this year are based upon the 2019 Motor Vehicle Registrations (MVR). The Townships leverage these funds with a State Capital Im-

provement Program, Community Development Program, License Revenue Improvement Program, etc. This leveraging of funds will have a great impact on improving the infrastructure within Hamilton County and our Townships. The Office of the Hamilton County Engineer forwards application forms to each township annually. The Townships complete the forms and return them to the Engineer for review and prioritizing. After the review process, the Engineer presents findings and recommendations to the Board of Hamilton County Commissioners for final authorization.

When approved by the Board of Hamilton County Commissioners, the Clerk of the Board issues a Volume and Image number to record the legislation. The Townships that have approved projects are sent a letter informing them of the approval.

The Township may request a warrant by a letter of invoice to the Engineer for the funds to be dispersed. The letter must include the dollar amount being requested, the project name, and the year of approval for 20% funding. The Hamilton County Auditor's Office issues payment directly to the Township. The funds are for use on the project specified. When the project is complete, the Township is expected to submit a full accounting to the Engineer. Funds not required for the named project are to be returned to the Engineer.

Funding Source

he 20% program funding is from funds received from the sale of license plates within the Township limits. This year, each Township receives an allotment percentage based on the year 2019 annual actual Motor Vehicle Registrations. This Fund provides approximately \$200,000.00 annually, and provides provisions for carry over.

Funds set aside for a Township for a 20% project must be paid to the Township, even if these monies ultimately must be returned to the Engineer. For example, in a case where the requested/approved project is to be performed by a Consultant/Contractor under the Engineer's contract (such as engineering, resurfacing, etc.) the monies shall be requested as detailed and forwarded to the Township. The Engineer will notify the Township of payment due by copy of Consultant/Contractor invoice whereby the Township shall send payment to the Engineer who in turn pays the Consultant/Contractor. If the final contract amount is lower than the funding received from the 20% funds, the Township must return the balance to the Engineer for deposit back into the 20% fund account.



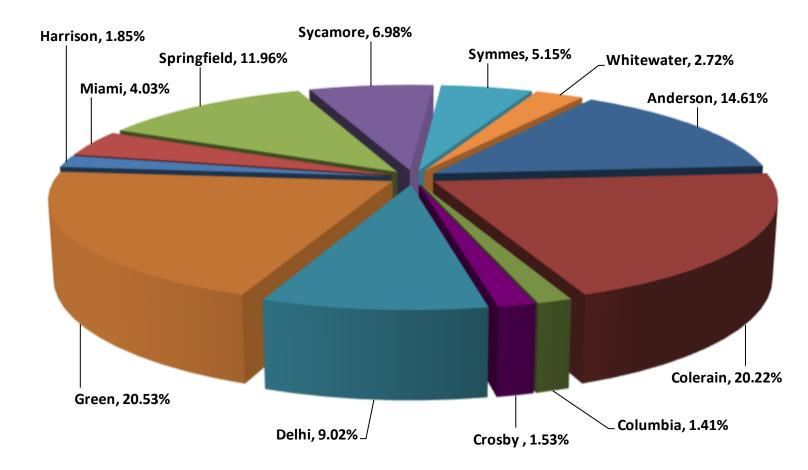
Type of Registration	2018 DISTRICT UNITS*	2019 DISTRICT UNITS**	2018 TOWNSHIP UNITS*	2019 TOWNSHIP UNITS**	
Passenger Car	646,868	650,934	243,496	244,555	
Motor Homes	1,728	1,798	936	946	
Motorcycles	17,417	17,221	7,978	7,896	
House Vehicles	4,867	4,872	2,824	2,890	
Mopeds	64	108	19	21	
Unconventional Vehicles	117	265	39	51	
Non-Commercial Trailer	18,005	17,685	10,262	10,081	
Non-Commercial Trucks	60,929	61,770	29,955	30,397	
Farm Trucks	170	161	140	137	
Buses	1,017	1,017	281	315	
Commercial Trailers	13,137	12,702	4,878	4,974	
Non-IRP Trucks	44,094	46,009	12,743	12,121	
IRP Trucks	8,436	8,323	3,305	3,370	
Transfers	51,052	51,759	16,965	17,027	
Conversions & Add Weight	119	111	89	64	
TOTAL REGISTRATION:	868,020	874,735	333,910	334,845	
*Source: State of Ohio, Bureau of Motor Vehicles as of Dec 2018 **Source: State of Ohio, Bureau of Motor Vehicles as of Dec 2019					



LICENSE REVENUE TOWNSHIP DISTRIBUTION

TOWNSHIP	2019 M V R ANNUAL	2019 PERCENT	2020 YTD MONIES	2019 YTD AWARDED	2020 AVAILABLE
Anderson	\$29,230	14.61%	\$930,894	\$872,624	\$58,270
Colerain	\$40,430	20.22%	\$1,330,444	\$1,249,534	\$80,910
Columbia	\$2,810	1.41%	\$99,701	\$75,156	\$24,545
Crosby	\$3,050	1.53%	\$94,123	\$74,662	\$19,461
Delhi	\$18,040	9.02%	\$622,793	\$604,753	\$18,040
Green	\$41,060	20.53%	\$1,286,648	\$1,245,588	\$41,060
Harrison	\$3,700	1.85%	\$122,611	\$107,978	\$14,633
Miami	\$8,070	4.03%	\$246,919	\$197,788	\$49,131
Springfield	\$23,910	11.96%	\$744,970	\$721,060	\$23,910
Sycamore	\$13,960	6.98%	\$478,855	\$421,995	\$56,860
Symmes	\$10,300	5.15%	\$331,401	\$290,765	\$40,636
Whitewater	\$5,440	2.72%	\$160,754	\$149,913	\$10,841
Totals	\$200,000	100.00%	\$6,450,113	\$6,011,816	\$438,297

2019 Township License Revenue Distribution



License Revenue –Continued ANNUAL TOWNSHIP DISTRIBUTION

Township	Project Yea	ar Project Description	Approved	Year Paid Township
Anderson	1990	PAVEMENT MANAGEMENT	\$11,050.00	1990
	1991	BARTLES	\$10,275.00	1991
	1992	BARTLES CONSTRUCTION	\$62,741.00	1992
	1994	SIGNAL HILL SLIDE REPAIR	\$50,000.00	1995
	1995	DEBOLT ROAD REHABILITATION	\$10,000.00	1995
	1996	LAWYER POINTE CANCELLED	\$0.00	n/a
	1997	PINWELL DRIVE	\$50,000.00	1998
	1998	NAGEL / BEECHMONT	\$60,000.00	2000
	1999	RIVERBY DRIVE	\$18,100.00	2000
	1999	ENGINEERING FOR SCIP PROJECT	\$15,000.00	2000
	2000	AYERSHIRE WILSHIRE SUNWAY	\$30,000.00	2001
	2001	FOREST PARK SUBDIVISION	\$31,824.00	2001
	2002	FOREST LAKE SUBDIVISION	\$30,000.00	2002
	2003	PAVEMENT CONDITION SURVEY	\$12,000.00	2003
	2004	BRUNS LANE	\$48,710.00	2004
	2005	SIGNAL HILL	\$29,500.00	2006
	2006	COVENTRY WOODS	\$31,935.00	2006
	2007	2007 STREET RESURFACING	\$30,247.00	2007
	2008	2008 STREET RESURFACING	\$30,191.00	2008
	2009	2009 STREET REHABILITATION	\$29,442.00	2010
	2010	2010 RESURFACING	\$17,796.00	2011
	2012	DYER STREET REHABILITATION	\$29,349.00	2012
	2016	CURB AND ADA RAMP IMPROVEMENTS	\$58,561.00	2016
	2010	SHERWOOD SUBDIVISION	\$88,316.00	2010
	2014	2018 STREET REHABILITATION	\$58,547.00	2014
	2010	ANDERSON TOTAL:	\$843,584.00	2010
Colerain	1990	PAVEMENT REHABILITATION EARL	\$4,600.00	1990
	1990	COLERAIN / SPRINGDALE INTERSECTION	\$20,000.00	1990
	1991	COLERAIN CORRIDOR STUDY	\$5,000.00	1991
	1991	EARL AVENUE RECONSTRUCT PHASEII	\$24,105.00	1991
	1991	SHELDON DRIVE RECONSTRUCT, ENGINEERING ONLY	\$19,366.00	1991
	1992	ROUNDTOP, CLARA, MCGILL, PRECHTEL	\$31,700.00	1992
	1992	PRECHTEL	\$23 <i>,</i> 850.00	1997
	1993	1993 ISSUE 2 RESURFACING	\$48,113.00	1993
	1994	1994 RESURFACING	\$40,000.00	1994
	1995	COLERAIN CORRIDOR SUB AREA 1	\$85,630.00	1995
	1997	1997 RESURFACING	\$48,690.00	1998
	1998	1998 STREET REHABILITATION	\$43,580.00	1999
	1999	VARIOUS ROADS REPAIR PROJECT	\$43,580.00	2000
	2000	RESURFACING2000	\$43,580.00	2000
	2001	RESURFACING2001	\$43,580.00	2001
	2002	RESURFACING2002	\$42,732.00	2002
	2003	VARIOUS ROADS RESURFACING	\$42,732.00	2003
	2004	2004 STREET REHABILITATION	\$42,522.00	2004
	2005	VARIOUS ROADS REHABILITATION	\$39,218.00	2005
	2006	2006 RESURFACING AND CONCRETE WORK	\$40,390.00	2006
	2007	2007 STREET RESURFACING	\$40,035.00	2007
	2008	2008 STREET RESURFACING	\$40,035.00	2008
	2009	2009 STREET RESURFACING	\$40,035.00	2009
	2010	2010 RESURFACING	\$31,367.00	2010
	2011	2011 STREET RESURFACING	\$40,313.00	2011
	2012	2012 RESURFACING PROGRAM	\$40,313.00	2012
	2016	2016 STREET REHABILITATION	\$121,597.00	2016
	2013	2013 RESURFACING PROGRAM	\$40,578.00	2013
	2013	2018 STREET REHABILITATION	\$81,813.00	2013
		COLERAIN TOTAL:	\$1,209,054.00	

License Revenue-Continued ANNUAL DISTRIBUTION

Township	Project Year	Project Description	Approved	Year Paid Township
Columbia	1992 1995 1997 1999 2000	PAVEMENT EVAL RIDGEWOOD SUBD 1995 ROAD RESURFACING FAIRHURST DRIVE VARIOUS ROADS REPAIR PROJECTS RESURFACING 2000	\$6,784.00 \$7,116.00 \$4,744.00 \$4,744.00 \$2,372.00	1992 1997 1997 2001 2000
	2002 2009 2011	BERWICK STREET RESURFACING RIDGE & HIGHLAND STREET RESUFACING COLUMBIA TOTAL:	\$4,210.00 \$16,264.00 \$7,187.00 \$53,421.00	2002 2010 2011
Crosby	1999 2002 2004 2009 2011 2013	VARIOUS ROADS REPAIR PROJECT RESURFACING 2002 2004 STREET REHABILITATION 2009 STREET RESURFACING ARISTOCRAT DRIVE CRACK SEALING CHIPSTONE DRIVE CROSBY TOTAL:	\$23,676.00 \$6,988.00 \$4,560.00 \$12,400.00 \$5,520.00 \$5,107.00 \$58,251.00	1999 2003 2006 2011 2012 2013
Delhi	1990 1990 1991 1991 1992 1993 1994 1998 2000 2001 2004 2005 2006 2007 2008 2009 2010 2011 2012 2013 2014 2015 2016 2017 2018 2019	PAVEMENT MGMT SURVEY & PROGRAM PAVEDEX STUDY PAVEDEX STUDY FAYSEL DRIVE PAVEMENT MGMT UPDATE/UPGRADE DYNAFLECT TESTING OF ROADS SALT DOME FACILITY PAVEMENT MGMT STUDY PAVEMENT MGMT STUDY PAVEMENT MGMT STUDY PAVEMENT MGMT STUDY 2005 STREET REHABILITATION PAVEMENT MGMT STUDY 2007 STREET RESURFACING 2008 STREET RESURFACING 2009 STREET RESURFACING 2011 STREET RESURFACING 2012 STREET REHABILITATION PROGRAM 2013 STREET REHABILITATION PROGRAM 2014-A STREET REHABILITATION PROGRAM 2015-A STREET REHABILITATION PROGRAM 2016-A STREET REHABILITATION PROGRAM 2017-A REHABILITATION PROGRAM 2019 STREET REHABILITATION 2019 STREET REHABILITATION 2019 STREET REHABILITATION	\$14,750.00 \$3,935.00 \$2,805.00 \$26,500.00 \$9,749.00 \$13,840.00 \$105,000.00 \$9,355.00 \$11,300.00 \$24,100.00 \$15,500.00 \$15,500.00 \$15,500.00 \$15,500.00 \$18,540.00 \$18,692.00 \$11,091.00 \$18,549.00 \$18,549.00 \$18,549.00 \$18,549.00 \$18,184.00 \$18,181.00 \$18,183.00 \$18,183.00 \$18,100.00 \$586,653.00	1990 1990 1991 1991 1992 1993 1994 1998 2000 2002 2004 2005 2006 2008 2008 2008 2009 2010 2011 2012 2013 2014 2015 2016 2017 2018 2019
Green	1990 1991 1991 1992 1993 1994 1995 1996 1997 1998 1999	WYNNBURNE DRIVE WHITE OAK DR REHABILITATION GREENWAY,WOODHAVEN,MOONRIDGE RECONSTRUCT/REHAB LA GRANGE LN RIDGEDALE DRIVE REHAB TURF LANE REHAB MENZ LANE STEVIE LANE SUMMERDALE DRIVE 1998 STREET REHABILITATION CLEARVIEW AVE REHABILITATION	\$41,735.00 \$40,000.00 \$10,885.00 \$27,298.00 \$37,053.00 \$38,000.00 \$39,910.00 \$41,370.00 \$39,000.00 \$41,775.00 \$40,000.00	1990 1991 1992 1993 1994 1995 1996 1997 1998 1999

License Revenue –_{Continued} ANNUAL DISTRIBUTION

Township	Project Year	Project Description	Approved	Year Paid Township
Green	2000	HAUBNER RD REHABILITATION	\$41,772.00	2000
	2001	VALLEYBROOK DRIVE	\$39,860.00	2001
	2002	RUEBEL PLACE	\$39,884.00	2002
	2003	TALLOAK COURT RESURFACING	\$39,884.00	2003
	2004	LINSAN DRIVE REHABILITATION	\$40,000.00	2004
	2005 2006	EPLEY ROAD IMPROVEMENT (SCIP MATCH) FLORIDALE LANE	\$40,000.00	2005 2006
	2008	2007 STREET RESURFACING	\$40,000.00 \$41,700.00	2008
	2007	2008 STREET RESURFACING	\$41,700.00	2007
	2009	2009 STREET RESURFACING	\$41,700.00	2009
	2010	2010 STREET RESURFACING	\$31,788.00	2011
	2011	2011 STREET RESURFACING	\$40,469.00	2011
	2012	2012 STREET RESURFACING	\$40,469.00	2012
	2013	2013 STREET REHABILITATION PROGRAM	\$40,502.00	2013
	2014	2013 STREET REHABILITATION PROGRAM	\$40,927.00	2014
	2015	2015 STREET REHABILITATION PROGRAM	\$41,747.00	2015
	2017	2017 STREET REHABILITATION PROGRAM	\$82,560.00	2017
	2018	2018 STREET REHABILITATION PROGRAM	\$41,360.00	2018
	2019	2019 STREET REHABILITIATION PROGRAM	\$41,120.00	2020
		GREEN TOTAL	\$1,204,468.00	
Harrison	1991	LEES CREEK ROAD	\$18,651.00	1992
	1995	1995 ROAD REHAB	\$3,633.00	1995
	1996	HOPPING SLIDE	\$25,000.00	1997
	2007	2007 STREET RESURFACING	\$18,442.00	2007
	2014	FARMLAND DRIVE	\$16,280.00	2014
	2016	NEW BIDDINGER & LEES CREEK INT	\$15,039.00	2016
		HARRISON TOTAL:	\$97,045.00	
Miami	1993	TOWER ROAD RESURFACING	\$5,612.33	1993
	1997	PICKWAY DRIVE	\$53,793.00	1997
	2002	FROGTOWN STREET IMPROVEMENTS	\$11,912.00	2003
	2004	QUADRANT DRIVE RESURFACING	\$11,300.00	2004
	2007	2007 STREET RESURFACING	\$20,000.00	2008
	2010	2010 RESURFACING	\$23,110.00	2011
	2014	WHISPERING FARM TRAIL	\$31,000.00	2014
		ΜΙΑΜΙ ΤΟΤΑΙ:	\$156,727.33	
Springfield	1990	FEASIBILITY STUDY-DRAINAGE/ST. REHAB	\$27,034.00	1990
-	1991	HOLYHCK,FALMTH,CHRSTOPL,RYNRD	\$16,000.00	1991
	1992	HOLYHCK,FALMTH,CHRSTOPL,RYNRD	\$32,823.00	1992
	1993	EDGEMONT TERRACE ENGR	\$24,700.00	1993
	1994	MT HEALTHY HGTS	\$24,634.00	1995
	1995	HOLLYHOCK SUBD	\$24,733.00	1995
	1996	EDGEMONT TERRACE	\$24,689.00	1996
	1997	1997 RESURFACING	\$24,689.00	1998
	1998 1999	1998 RESURFACING	\$24,689.00 \$24,689.00	1999 1999
	2000	VARIOUS ROADS REPAIR PROJECTS RESURFACING 2000	\$24,689.00 \$24,689.00	2000
	2000	RESURFACING 2000	\$24,689.00	2000
	2001	WINTONDALE SUBD RESURFACING	\$24,089.00	2001
	2002	MILLBROOK SUBD	\$21,668.00	2002
	2004	PAVEMENT MANAGEMENT SYSTEM STUDY	\$14,200.00	2004
	2005	2005 STREET REHABILITATION	\$26,610.00	2005
	2006	2006 RESURFACING	\$22,162.00	2006
	2007	2007 STREET RESURFACING	\$22,479.00	2007
	2008	2008 STREET RESURFACING	\$22,479.00	2008
	2009	2009 STREET RESURFACING	\$22,952.00	2009

License Revenue-Continued ANNUAL DISTRIBUTION

Township	Project Year	Project Description	Approved	Year Paid Township
Springfield	2010	2010 RESURFACING	\$16,567.00	2010
-p8	2011	2011 STREET RESURFACING	\$22,913.00	2011
	2012	2010 RESURFACING	\$22,913.00	2012
	2013	2013 ROAD IMPROVEMENT	\$22,724.00	2013
	2013	2014 PAVEMENT REJUVINATION PROGRAM	\$22,863.00	2013
	2015	2014 PAVEMENT REJUVINATION PROGRAM	\$11,072.00	2015
	2015	2015 PAVEMENT REJUVINATION PROGRAM	\$12,146.00	2015
	2015	McKELVEY ROAD STORM SEWER	\$23,260.00	2015
	2010			
		PAVEMENT PRESERVATION PROJECT	\$23,246.00	2017
	2018 2019	2018 ASPHALT REJUVINATION PROGRAM 2019 ASPHALT REJUVINATION PROGRAM	\$23,520.00 \$23,780.00	2018 2019
		SPRINGFIELD TOTAL:	\$697,280.00	
Sycamore	1991	91 ROAD IMPROVE PROG (91-04 RESURF)	\$40,000.00	1991
•	1993	JUD, HUDDLESTON, ESTERMARIE DRIVE REHABILITATION	\$19,043.22	1994
	1994	1994 RD IMPROVEMENT	\$6,383.00	1994
	1995	1995 RD IMPROVEMENT	\$17,868.00	1995
	1996	1996 RD RESURFACING	\$13,800.00	1997
	1997	1997 RESURFACING	\$13,800.00	1997
	1998	1998 RESURFACING	\$13,800.00	2000
	1999	1999 RESURFACING	\$13,800.00	2000
	2000	KUGLER MILL	\$13,800.00	2000
	2000	HIGH POINT SUBD	\$13,800.00	2001
	2001	2002 RESURFACING	\$15,006.00	2002
	2002		\$15,006.00	2002
		GOLDCOAST, REDSKY, PALACE		
	2004	GOLDCOAST, REDSKY, PALACE	\$12,983.00	2004
	2005		\$14,968.00	2005
	2006	STURBRIDGE SUBDIVISION	\$15,455.00	2008
	2008	2008 STREET RESURFACING	\$29,605.00	2008
	2009	STURBRIDGE SUBDIVISION	\$14,588.00	2009
	2012	STREET REHABILITATION	\$37,571.00	2012
	2016	2016 CURB PROGRAM WHITEWATER	\$57,819.00	2016
		SYCAMORE TOTAL:	\$379,095.22	
Symmes	1990	ARNOLD LANE IMPROVEMENT	\$12,910.00	1990
-	1991	ARNOLD LN IMPROVE, ADD'L ENGR	\$7,975.00	1991
	1992	EMERGENCY SIGNAL	\$3,900.00	1992
	1994	SHORE DR REPAIR	\$9,800.00	1994
	1996	SALT DOME	\$80,495.54	1996
	2005	SALT DOME	\$60,000.00	2006
	2013	2013 ROAD RESURFACING	\$54,286.00	2013
	2015	2016 ROAD RESURFACING	\$31,062.00	2015
	2010	SYMMES TOTAL:	\$260,428.54	2010
\A/bito	1995	MIAMITOWN STORM SEWER & RESURF	\$30,000.00	1995
Whitewater			\$10,000.00	
	1997			1997
	2000		\$15,696.00	2001
	2014	MIAMITOWN STREETS REHABILITATION	\$68,036.00	2001
	2018	KOPP LANE REHABILITATION	\$20,780.00	2018
		WHITEWATER TOTAL:	\$144,512.00	

TOTAL TOWNSHIP EXPENDITURES TO DATE: \$5,690,519.09

OWNSHIP AND COUNTY ENGINEER PROJECT DESCRIPTIONS



FOR PROGRAM YEAR 2019

DISTRICT 2 - HAMILTON COUNTY & TOWNSHIP

2019 Township & County Project Descriptions

2019 Township & County Partnership - Roads

Hamilton County & Delhi Township

Anderson Ferry Road (Rapid Run to Delhi Pike) Estimated cost: \$479,100 LTIP grant totaling \$374,550 was awarded for this project. Pavement rehabilitation & curb repair

Construction to Commence: Spring , 2020 Anticipated Completion: October, 2020

Hillside Road Culvert Repair

Estimated cost: \$397,205 LTIP grant totaling \$198,602 was awarded for this project. Replacement of culvert, wing walls, and pavement reconstruction

Anticipated Completion: Spring, 2020

Hamilton County & Green Township

Cheviot Road (North Bend to Jessup) Financial partnership with Green Township Estimated cost \$3,274,310. STP grant of \$4,469,715 has been awarded for this project.

Final year of construction- This project will see the northbound curb lane carrying traffic from North Bend to Tallahassee extended to the intersection with Jessup Road. Additional work to include major rehabilitation of the pavement and resurfacing with 3" asphalt.

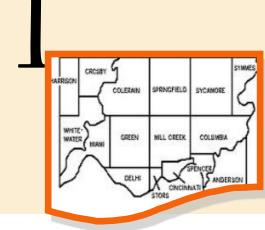
Anticipated Completion Date: Fall, 2020

Harrison Avenue (Old Rybolt to Veterans Park) Funding contribution from Green Township Board of Trustees Estimated cost: \$1,497,000. SCIP grant totaling \$604,300 was awarded for this project

Replacement of the westbound concrete lanes with full depth asphalt

Anticipated Completion: October, 2020

OWNSHIP AND COUNTY ENGINEER PROJECT DESCRIPTIONS



FOR PROGRAM YEAR 2019 - CONTINUED

DISTRICT 2 - HAMILTON COUNTY & TOWNSHIP

2019 Township & County Projects - Continued

Hamilton County & Green Township - continued

Race Road (Boomer to Windmere)

Estimated cost: \$1,497,000. LTIP grant totaling \$670,000 was awarded for this project. Pavement rehabilitation & curb repair

Construction to Commence: Spring, 2020 Anticipated Completion: December, 2020

Hamilton County & Springfield Township

Winton Road & Lakeview Park Subdivision Improvements

Financial partnership with Springfield Township Estimated Cost: \$2,364,090. SCIP loan totaling \$3,147,000 awarded for this project.

First year of construction

Hamilton County - Winton Road (Sarbrook Drive to Greenhills Corp.)

Springfield Township - Lakeview Park Subdivision: Lakeside Drive, Lakeshore Drive, Lakepark Drive, Winlake Drive, Chatterton Drive & Jackpine Court.

Winton Road - Major rehabilitation of the pavement and resurfacing with 3" asphalt.

Lakeview Park - Extensive full & partial depth repairs, installation of under-drain and stress absorbing membrane. Resurfacing with 2.5" asphalt. Asphalt rejuvenation.

Completed: Fall, 2019

Hamilton County & Whitewater Township

Harrison Avenue & West Road Improvements

Estimated cost: \$3,760,000. LTIP grant totaling \$1,880,000 awarded for this project.

First year of construction Harrison Avenue (West Rd. to east intersection with Dry Fork Rd.) Rehabilitation of the pavement and resurfacing with 3" asphalt. Several road shoulder embankment failures are to be reconstructed utilizing granular base material and full depth asphalt.

West Road (Harrison Avenue to Dry Fork Road) Rehabilitation of the pavement and resurfacing with 3" asphalt.

In addition to the two Hamilton County roads noted, Whitewater Township will be funding the rehabilitation of Kopp Lane as part of this construction contract.

Completed: Fall, 2019



PROJECT DESCRIPTIONS FOR 2019

HAMILTON COUNTY ENGINEER'S OFFICE

2019 Hamilton County & County Project Descriptions 2019 Hamilton County Road Projects

Pippin Road (Compton Road to Galbraith Road)

Estimated cost: \$5,994,876 Grant funding totaling \$2,150,000 awarded for this project. This includes STP grant of \$1,250,000 and LTIP grant of \$900,000.

Second phase of Pippin Road Improvements. Pavement rehabilitation and resurfacing with 3" asphalt. The pavement and shoulder/ embankment are to be reconstructed in a 300' area in the 8800 block. Super-elevation of the roadway and installation of an openfaced friction course of asphalt in a 1,200' long area of curved roadway north of Mercury Drive. Construction of 11,000' of new curb and replacement of existing storm sewer and the construction of an additional 2,500' of new storm sewer. Addition of turn lanes for Dolphin & Neptune Drives and Mercury Avenue.

Construction completed: Summer, 2019

Winton Road (Fleming to Sarbrook)Estimated cost: \$1,850,000First year of constructionGrant funding totaling \$3,199,690 awarded for this project. This includes STP grant of \$2,844,173 and LTIP grant of \$355,520

Widening to accommodate the construction of a dual left-turn lane beginning approximately 200' north of the intersection with Fleming and continuing northward throughout the project limits. Left turn lane to be installed at the entrance to the Powell/Crosley YMCA. Sidewalk will be reconstructed 50% wider than that in place at this time, and will be integrated into the back of curb. Pavement repair including substantial full & partial depth repairs to the base & sub-base, curb reconstruction, repair of existing storm water inlets and pipe; construction of new storm water inlets and pipe in widening area. Upon completion repair items, the entire project areas will be resurfaced with of 3' asphalt, and the replacement of the existing traffic signals at the intersection at Fleming.

Anticipated Completion Date: Spring, 2020

2019 Township & County Projects Descriptions 2019 Hamilton County Pavement Resurfacing Program

Anderson Township

Mt. Carmel Road : Appleblossom to House No. 3118

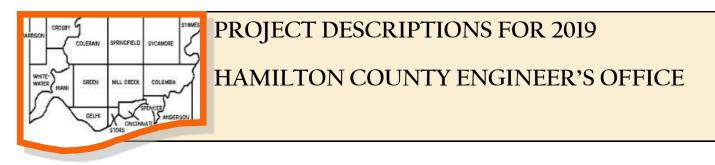
Colerain Township

Blue Rock Road : Flick to East Miami River Civic Center Drive: Pippin Road to Hamilton Avenue (US 127) East Miami River Road: Blue Rock to 8400 Block Springdale Road: Season Drive to Springfield Twp. Corporation West Kemper Road: Lick Road to house no. 3110

Columbia Township

Newtown Road: Newtown Corporation to Wooster Pike (US 50)

<u>Green Township</u> South Road: Werk to Southpointe



2019 Hamilton County Pavement Resurfacing Program - continued

Springfield Township

Leacrest Road: Meadowcrest to Woodlawn Corporation Springdale Road: Colerain Twp. Corp. to Greenhills Corporation

Whitewater Township

Simonson Road: Kilby Road to Dry Fork Road

2020 Township & County Project Descriptions 2020 Township & County Partnership - Roads

Hamilton County & Anderson Township

Bridle Road (entire length)

Estimated cost: \$871,871. LTIP grant totaling \$439,371 was awarded for this project Pavement rehabilitation Construction to Commence: Spring, 2020 Anticipated Completion: December, 2020

Broadwell & Mt. Carmel Roads

Estimated cost: \$1,200,000. LTIP grant totaling \$239,000 was awarded for this project Pavement rehabilitation Construction to Commence: Spring, 2020 Anticipated Completion: December, 2020

Hamilton County & Colerain Township

East Miami River Road (Harrison to .7 mile north) Estimated cost: \$1,541,000. LTIP grant totaling \$770,500 was awarded for this project

Pavement rehabilitation & reconstruction Installation of traffic signal & turn-lanes at intersection with Harrison Avenue

Construction to Commence: Fall, 2020

Anticipated Completion: December, 2021

2020 Hamilton County Road Projects

Resurfacing Program Estimated Cost: \$2,000,000



PROJECTED 2020 AND 2021 **ROADWAY PROJECTS**



DDOJECTS 2020

PROJECTS 2020	DESCRIPTIONS	ESTIMATE
Resurfacing Program	Resurfacing Various Roadways	\$3,750,000
Guardrail Program	Replace Guardrail Various Roadways	\$250,000
Friction Pavement Program	Treating Various Roadways	\$100,000
Broadwell & Mt. Carmel Rds.	Resurfacing and Rehabilitation Improvement	\$1,578,000
Bridle Road (Eight Mile to Little Dry Run)	Resurfacing and Rehabilitation Improvement	\$871,871
E. Miami River and Harrison Intersection	Resurfacing and Rehabilitation Improvement	\$1,541,000
Fields Ertel & McCauley Intersection-Right of Way	Right of Way	\$50,000
Fields Ertel & Conrey Intersection-Right of Way	Right of Way	\$225,000
Fields Ertel & Butler Warren Int/Right of Way	Right of Way	\$225,000
Fields Ertel Road (Snider to Wilkens Blvd)	Engineering	\$750,000
Harrison Road (Wessleman to Filview Cr. E. Jct.)	Widening and Resurfacing	\$6,507,351
Harrison Road (Veterans' Park to Johnson)	Resurfacing	\$300,000
Hubble Road (W. Terminus to Cheviot)	Drainage Engineering	\$30,000
Kugler Mill Road (Blue Ash to Montgomery)	Widening and Resurfacing	\$3,437,750
Shady Lane & Bridgetown Roundabout	Right of Way	\$500,000
General Engineering	Engineering	\$200,000
Geotechnical Engineering and Testing	Engineering	\$200,000

SUBTOTAL 2020

<u>\$20,515,972</u>

Projects projected are dependent upon available financial leverage to secure the needed funding.

PROJECTS 2021	DESCRIPTIONS	ESTIMATE
Resurfacing Program	Resurfacing Various Roadways	\$4,000,000
Guardrail Program	Replace Guardrail Various Roadways	\$250,000
Friction Pavement Program	Treating Various Roadways	\$100,000
Galbraith Road (Ridgeview to Vine)	Resurfacing and Rehabilitation Improvement	\$1,400,000
Kemper Road (Elkwood to Mill)	Resurfacing and Rehabilitation Improvement	\$292,101
Bridgetown & Shady Lane Construction	Roundabout Intersection	\$2,000,000
Fields Ertel & McCauley Construction	Intersection	\$3,000,000
Fields Ertel & Conrey Construction	Intersection	\$3,000,000
Fields Ertel Road (Snider to Wilkens Blvd)	Right of Way	\$800,000
Hubble Road (W. Terminus to Cheviot)	Drainage and Resurfacing Improvement	\$1,324,730
Plainfield Road (Blue Ash Corp. to Sycamore Rd.)	Resurfacing and Rehabilitation Improvement	\$2,889,700
General Engineering	Engineering	\$200,000
Geotechnical Engineering and Testing	Engineering	\$200,000

SUBTOTAL 2021 \$19,456,531

TOTAL AMOUNT (2020 & 2021) \$39,972,503

Projects projected are dependent upon available financial leverage to secure the needed funding.



PROJECTED 2020 AND 2021 BRIDGE AND SLIDE PROJECTS



PROJECTS 2020	DESCRIPTION	ESTIMATE
Bridge Maintenance	Repair	\$250,000
Asbury Road Slide	Slide Correction & Associated Improvements	\$1,229,100
Birney Lane Culvert	Engineering	\$30,000
Blue Rock Slide Correction at Sheits	Slide Correction	\$124,047
Blome Road (INH-0157)	Rehabilitation	\$1,536,220
Hopper Road Culvert	Culvert Replacement	\$150,000
Kleeman Court Road (B-0024)	Engineering	\$80,000
Markley Road Culver—FEMA	Replacement	\$28 <i>,</i> 595
Markley Road Slide—FEMA	Slide Correction	\$224,405
Sheed Road (B-0203)	Replacement	\$400,000
Wesselman Road Slide at 7217—FEMA	Slide Correction	\$204,225
Wesselman Road Slide at 7258—FEMA	Slide Correction	\$300,172
Witt Road Slide—FEMA	Slide Correction	\$112,827
Zion Hill Road Slide—FEMA	Slide Correction	\$166,000
Engineering FEMA Projects	Engineering	\$150,000
Western Hills Viaduct	Permissive Auto Local Match	\$1,750,000

SUBTOTAL 2020

<u>\$6,735,591</u>

PROJECTS 2021	DESCRIPTION	ESTIMATE
Bridge Maintenance	Repair	\$250,000
Beerman Road (B-0005)	Replacement	\$200,000
Birney Lane Culvert	Replacement	\$175,000
Hillside Road Slide	Slide Correction & Associated Improvements	\$1,136,561
Kleeman Court (B-0024)	Rehabilitation	\$175,000
Rapid Run Road (B-0238)	Replacement	\$500,000
River Road Slide	Slide Correction & Associated Improvements	\$1,000,000
Walton Creek Road	Engineering	\$100,000
Western Hills Viaduct	Permissive Auto Local Match	\$1,750,000

SUBTOTAL 2021 \$5,286,561

TOTAL AMOUNT (2020 & 2021): <u>\$12,022,152</u>

Projects projected are dependent upon available financial leveraging to secure the needed funding.

2019 COUNTY ROAD AND BRIDGE IMPROVEMENTS

PROJECT NAME	CONTRACTOR	AWARDED BID AMOUNT	LOCAL MATCH
Resurfacing	Barrett Paving	\$2,955,589	\$2,955,589
Micro Paving	Strawser Construction	\$40,102	\$40,102
Anderson Ferry Rd (Delhi to Rapid Run)	Barrett Paving	\$842,833	\$468,283
Race Road (Boomer to Windmere)	J R Jurgensen	\$1,250,812	\$625,406
Governor's Way (Mason to Union Cemetery)	Symmes Twp. Bid	\$275,000	\$275,000
Harrison Road (Old Rybolt to Veterans Park)	Sunesis Construction	\$2,030,498	\$1,281,908
Sycamore Road (Plainfield to Kenwood) Part 2 of 2	Barrett Paving	\$2,982,322	\$11,000
Bridge Maintenance Hillside Road Bridge (B-0759)	Prus Construction	\$227,769	\$227,769
Hillside Road Slide Correction	W. E. Smith	\$397,206	\$201,323
Keller Road Bridge (INH-0106)	Prus Construction	\$872,888	\$436,444
Shady Lane Culvert Replacement	Smith Corporation	\$54,540	\$54,540
Summit Road Slide Correction	W. E. Smith	\$236,620	\$236,620
Ragland / Turpin Bridge (F-0006) Replacement	Fred A. Nemann	\$327,788	\$327,788
Cliff Road Slide Correction	W. E. Smith	\$299,472	\$299,472
	SUBTOTAL:	\$12,793,439	\$7,441,244

Continued on Next Page

2019 COUNTY ROAD AND BRIDGE IMPROVEMENTS - Continued

2019 TOWNSHIP 20% FUND SUPPORTED PROJECTS

PROJECT NAME	TOWNSHIP	PROJECT COST	20% LOCAL MATCH
2019 Street Rehabilitation 2019 Street Rehabilitation 2019 Asphalt Rejuvenation	Delhi Green Springfield	\$967,855 \$1,603,000 \$72,607	\$18,100 \$41,120 \$23,780
	SUBTOTAL:	\$2,643,462	\$83,000

2019 MUNICIPAL ROAD FUND (MRF) SUPPORTED PROJECTS

PROJECT NAME	MUNICIPALITY	PROJECT COST	MRF LOCAL MATCH
Annual Bridge Maintenance Program Montgomery Road Highland Avenue Kenwood Road Adams Road Euclid Road (Miami to Camargo) East Kemper Road Webster Avenue Euclid Road (Miami to Hosbrook)	Cincinnati Montgomery Norwood Blue Ash Mt. Healthy Madeira Springdale Deer Park Madeira	\$1,000,000 \$10,574,632 \$680,000 \$471,000 \$440,000 \$497,585 \$463,290 \$200,000 \$381,385	\$1,000,000 \$300,000 \$120,000 \$200,000 \$88,000 \$50,000 \$145,430 \$100,000 \$50,000
	SUBTOTAL:	\$14,707,892	\$2,053,430
Grand To	tal of Project Activity:	<u>\$30,144,793</u>	<u>\$9,577,674</u>



2019 Paving

The County Engineer, as part of an ongoing roadway maintenance program, has performed resurfacing on the following list of roads. Included on this list are roads that were paved by utility companies, such as Duke Energy and Greater Cincinnati Water Works, as part of the pavement restoration requirements for new main installations in the roadway. As part of the resurfacing an attempt is made to install paved shoulder wherever possible. The length of roadways improved in 2019 totals 13.31 miles.

Road Name	From	То	Widening	Length
Suspension Bridge	1000' W of Kilby Rd	Kilby Rd		1,000
Civic Center	Pippin Rd	Waycross		2,534
Leacrest	Meadowcrest	Woodlawn Corp		2,307
West Kemper	Bridge 0323	3110 W Kemper		6,034
Mt Carmel	Appleblossom Rd	3718 Mt Carmel		2,081
Newtown	Newtown Corp (N)	Wooster Pk		2,638
Simonson	Kilby Rd	Dry Fork		2,839
South	Southpointe Dr	Werk Rd		7,828
Springdale	Season Dr	Greenhills Corp		16,467
Cheviot	North Bend Rd	Shortridge Cir	12' Tallahassee to Jessup	3,457
Kilby	5085 Kilby Rd	RR tracks		967
Winton	Sarbrook Dr	South Shore		4,043
Winton	Fleming	Sarbrook	12' entire length	2,678
East Miami River	8400 EMRR	Old Blue Rock		13,939
Adams	Carlsbory	Mt Healthy Corp		1,474
	•		Total Langth (ft)	70.200

 Total Length (ft.)
 70,286

 Total Length (miles)
 13.31

HAVE YOU SEEN US LATELY? The odds are "Yes"!

Hamilton County residents interact almost every day with the Storm Water District and may not be aware of it, but we are everywhere! You've probably seen our signs, watched our ads, or interacted with our very talented staff. We pride ourselves in serving our residents and communities and want to take this opportunity to tell you about us and all things we accomplished in 2019 on your behalf.

Who We Are?

The Hamilton County Storm Water District was established in response to the federally mandated Phase II storm water program. The Ohio EPA issues the National Pollutant Discharge Elimination System (NPDES) general permit for this program that authorizes the discharge of storm water. The partner agencies in the Storm Water District are the Hamilton County Engineers, Hamilton County Soil &



Water Conservation District, Hamilton County Public Health, Hamilton County Planning & Development, and Metropolitan Sewer District. The Storm Water District represents Hamilton County's commitment to storm water issues.

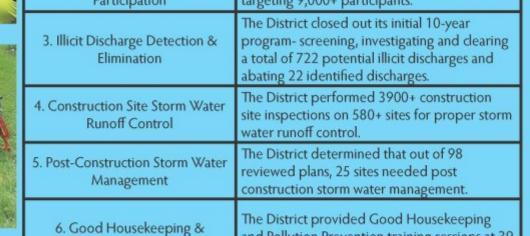
Accomplishments During 2019!

The permit requires us to implement six control measures designed to improve storm water.

3	Six Minimum Control Measures	Meeting and Exceeding the Measures	
	1. Public Education & Outreach	The District gave 390+ presentations on water related issues to 10,000 participants.	
	2. Public Involvement & Participation	The District was involved in 119 public events targeting 9,000+ participants.	
	3. Illicit Discharge Detection & Elimination	The District closed out its initial 10-year program- screening, investigating and clearing a total of 722 potential illicit discharges and abating 22 identified discharges.	
	4. Construction Site Storm Water Runoff Control	The District performed 3900+ construction site inspections on 580+ sites for proper storm water runoff control.	
	5. Post-Construction Storm Water Management	The District determined that out of 98 reviewed plans, 25 sites needed post construction storm water management.	
	6. Good Housekeeping & Pollution Prevention	The District provided Good Housekeeping and Pollution Prevention training sessions at 39 facilities for 328 municipal and township staff.	



For More Information Contact: Hamilton County Storm Water District 138 East Court Street Room 700 CAB Cincinnati, Ohio 45202 www.hcswd.org | (513) 946-4254

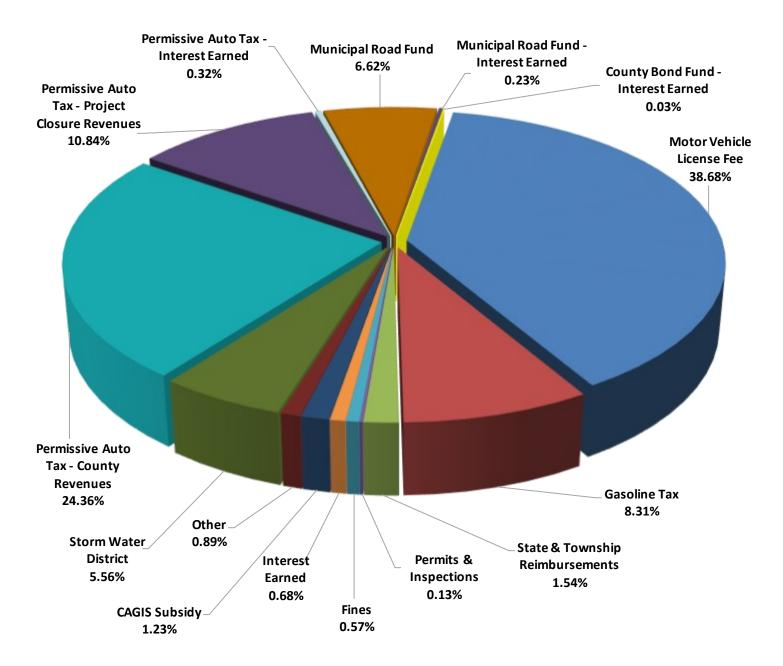


FINANCIAL REPORT 2019

2019 Revenues

2019 Revenues	Road & Bridge	Other Funds
Motor Vehicle License Fee	\$13,684,636.43	
Gasoline Tax	\$2,939,200.28	
State & Township Reimbursements	\$546,533.66	
Permits & Inspections	\$47,298.14	
Fines	\$201,003.17	
Interest	\$240,699.15	
CAGIS Subsidy	\$435,862.00	
Other	\$315,142.93	
Storm Water District		\$1,966,732.53
Permissive Auto Tax - County Revenues		\$8,617,204.22
Permissive Auto Tax - Project Closure Revenues		\$3,835,868.64
Permissive Auto Tax - Interest Earned		\$112,418.22
Municipal Road Fund		\$2,342,794.93
Municipal Road Fund - Interest Earned		\$81,580.57
County Bond Fund - Interest Earned		\$10,849.71
Subtotals:	<u>\$18,410,375.76</u>	<u>\$16,967,448.82</u>
	Total Revenues:	<u>\$35,377,824.58</u>

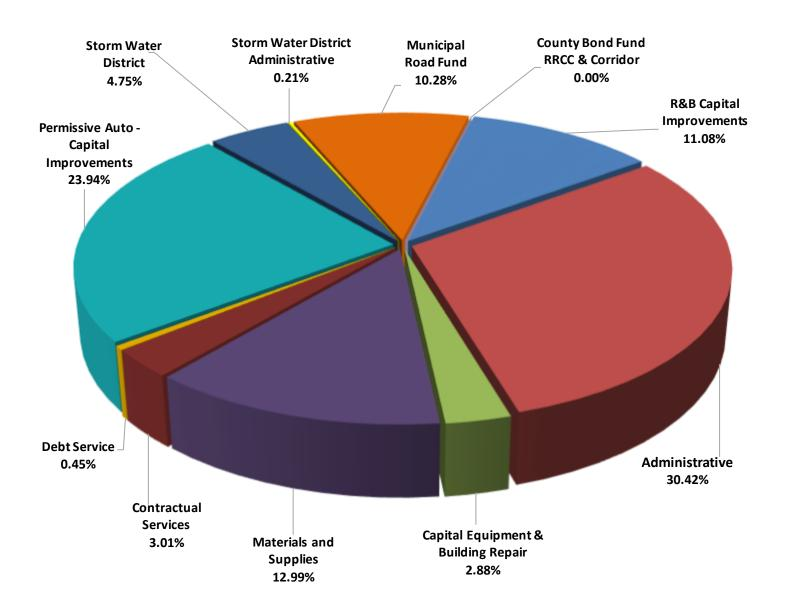
2019 Revenues



2019 Expenditures

2019 Expenditures		Road & Bridge	Other Funds
Capital Improvements		\$3,850,393.71	
Administrative		\$10,575,141.50	
Capital Equipment & Building Repair		\$1,002,030.59	
Materials and Supplies		\$4,515,278.09	
Contractual Services		\$1,047,197.61	
Debt Service		\$155,923.08	
Permissive Auto - Capital Improvements			\$8,322,274.14
Storm Water District			\$1,652,494.83
Storm Water District Administrative			\$72,353.08
Municipal Road Fund			\$3,572,905.00
County Bond Fund RRCC & Corridor			\$0.00
	Subtotals:	<u>\$21,145,964.58</u>	\$13,620,027.05
		Total Expenses:	<u>\$34,765,991.63</u>

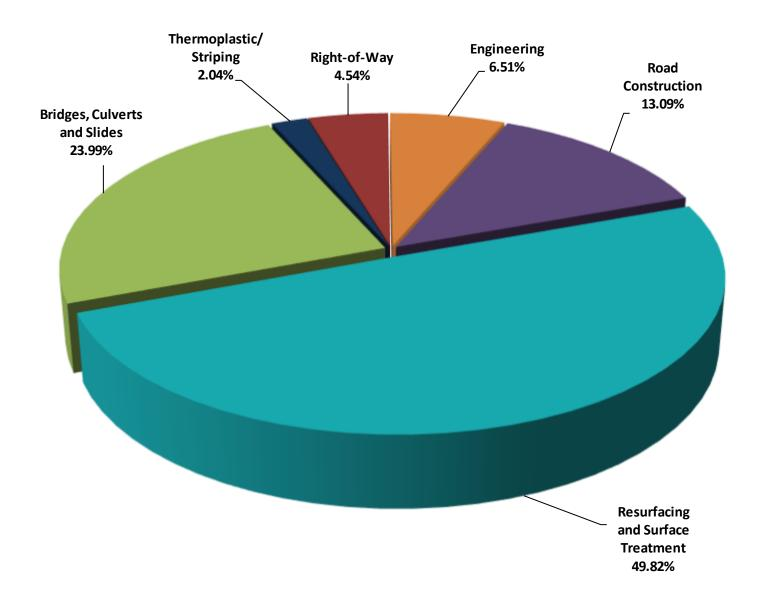
2019 Expenditures



2019 Local Funds Invested for Capital Improvements

	Road & Bridge	Other Funds
Road Construction		\$1,585,423.60
Resurfacing and Surface Treatment	\$2,955,647.85	\$3,076,559.85
Bridges, Culverts and Slides	\$497,431.96	\$2,408,040.08
Thermoplastic/Striping	\$247,313.90	
Right-of-Way		\$550,000.00
Engineering	\$150,000.00	\$638,794.11
Testing		\$63,456.50
Subtotals	: <u>\$3,850,393.71</u>	<u>\$8,322,274.14</u>
Total Capital Investments:		<u>\$12,172,667.85</u>

2019 Local Funds Invested for Capital Improvements



TRAFFIC OPERATION SUMMARY 2019



The Engineer's Traffic Department is responsible for performing traffic studies, which establish "No Parking Zones", "Multi-Way Stop" locations and the "Warrant Analysis" for the signalization of County owned intersections. Any recommendations resulting from these studies are then brought before the Board of County Commissioners who is the sole authority to apply traffic laws (except Speed Limits) in unincorporated areas of Hamilton County.

The Traffic Department also completes the "Speed Warrant Analysis" for roads and, if a change of the existing Speed Limit (lower or higher) can be warranted, the study must first have the Board of County Commissioners approval before being forwarded to the Director of the Ohio Department of Transportation (ODOT). ODOT determines the just and safe speed limit for that road in question and has the sole authority to set Speed Limits on County Roads.

In the process of performing these studies the Traffic Department gathers data that is valuable to the public for other purposes such as manual and mechanical traffic counts. The traffic counts are available on the Engineer's Website. Another is the gathering of the traffic crash reports from the Sheriff's Office and Township Police Departments into a database that can be used to better pinpoint crash locations by intersection, street address, and/or distances from the nearest intersection. Annually the Department will review thousands of traffic crash reports. This can assist in ascertaining current and potential problem areas.

The Traffic Department investigates and reports on numerous requests and complaints generated from various sources such as citizens, businesses, schools, public officials, etc. Also, they are responsible for the review of traffic control plans (signal, striping and/or signing). Other duties include preparing detour plans, sending out News Releases to advise the public of possible closures and delays and the layout of newly resurfaced county roads in preparation for striping.

The Traffic Department's Sign Shop is responsible for the striping and installation of all pavement markings on County Roads. It also has been used by numerous jurisdictions within Hamilton County for the straight-line striping of their roads.

Sign making assists Hamilton County Soil & Water

The Sign shop continues to work with the Hamilton County Soil & Water district by fabricating Stream Crossing Awareness Signs. This saves the district and participating municipalities money by our making them "in house". Previously, these signs were being made by private sign companies at approximately twice the price.

Meeting the New Standard for Sign Retro-reflectivity

The traffic department's sign shop has developed a policy to meet the new standards for sign retroreflectivity as set forth in the Ohio Manual of Uniform Traffic Control Devices (OMUTCD). The county has measured the retro-reflectivity of each sign that the county is responsible for, and has determined if the sign meets the minimum reflectivity standards. The county has over 19,000 signs on county roadways, of which have been replaced to meet the standards. With the assistance of grant funding from the state, the County in an effort to reduce accidents on curves is scheduled to install additional curve/ chevron signs in 2020.

Traffic Department Information --- Continued

New Traffic Signal Installations in 2019:

Traffic Signal Upgraded with an Uninterruptable Power Supply (UPS):		
LOCATION:	TOWNSHIP:	
Cheviot & Jessup	Green	
Cheviot & North Bend	Green	

New Signals Installed as part of Road Improvements:		
LOCATION:	TOWNSHIP:	
Cheviot & Jessup	Green	
Cheviot & North Bend	Green	

New FLIR Thermal Detection:

LOCATION:	TOWNSHIP:
Cheviot & Jessup	Green
Cheviot & North Bend	Green
Harrison & Belclare	Green
Harrison & Arbor Woods	Green

New Wave Tronix (Iron Armour) Detection:

LOCATION:	TOWNSHIP:
North Bend at Kroger	Green

New Flashing Yellow Arrow:

LOCATION:	TOWNSHIP:
Rybolt & Old Rybolt	Green

Cities and Townships that were striped in 2019:

City of Cheviot City of Harrison City of Mt Healthy City of Sharonville City of Springdale City of Wyoming Anderson Township Delhi Township Delhi Township Green Township Springfield Township Village of Addyston Village of Amberley Village of Elmwood Pl. Village of Glendale

Hamilton County Snow & Ice

2019 LANE MILEAGE MAINTAINED

CENTRAL DIVISION

County Roads	421.85
Other Roads	1.57
Ronald Reagan Highway	81.13
State Routes	143.81

CENTRAL TOTALS: <u>648.36</u>



EASTERN DIVISION

County Roads	328.42
Other Roads	8.44
Ronald Reagan Highway	34.09
State Routes	181.54

EASTERN TOTALS: <u>552.49</u>

WESTERN DIVISION

County Roads	519.14
Other Roads	5.81
State Routes	110.13
WESTERN TOTALS :	



LANE MILEAGE TOTALS: 1,835.93

County Snow & Ice - Continued





Congratulations to 2019 Snow Roadeo Winners!!

Long before the season changes and snow falls on the roadways, the Hamilton County Engineer held the Annual Snow Roadeo the week of September 17th, 2019.

Ted Hubbard, the Hamilton County Engineer, required all drivers to make safe driving a priority, especially during snow and ice conditions. In preparation for winter, this training/competition is held annually to make safe driving a priority **especially** during the snow and ice season.


This event provides the operators a chance to maneuver in tight predicaments that they may encounter while clearing the roadways of snow and ice. After completing the course, drivers are tested on truck maintenance, which includes a pre-trip inspection to be sure all parts of the truck and plow are operating properly.

From Tuesday September 17th, through Thursday, September 19th, 2019, County Engineer Ted Hubbard officiated over his Annual "Snow Roadeo". The Roadeo was held outdoors to a new location at the Hamilton County Fairgrounds. This event included a timed obstacle course and a vehicle maintenance inspection. While the weather could not provide the drivers with conditions that reflected snow and ice control on the roads, situations could be duplicated that provided the drivers with an opportunity to hone their driving skills. Approximately 183 drivers in total, which included over 60 drivers from the Hamilton County Engineer's department, more than 60 from the Townships, and approximately 50 from the Municipalities participated in response to Mr. Hubbard's invitation.


The Engineer's top drivers also participated and performed in the top 25 of the APWA Southwest Ohio Snow & Ice Conference/ PWOSWO Snow Roadeo held October 10th at the Mason Sports Complex.

Thanks to all who participated....





Kerry Kerkhoff 2nd Place Winner



Coy Tucker 3rd Place Winner



Joe Behrend 1st Place Winner



THEODORE B. HUBBARD, P.E.- P.S. HAMILTON COUNTY ENGINEER

Todd Portune Center for County Government 138 East Court Street, Room 700 Cincinnati, Ohio 45202

513.946.4250 FAX: 513.946.4288

www.hamilton-co.org/engineer

EMAIL: ted.hubbard@hamilton-co.org